COOPERATIVE TUG HILL COUNCIL OF GOVERNMENTS

Boylston • Florence • Harrisburg • Lewis • Leyden • Lorraine • Martinsburg • Montague Osceola • Pinckney • Redfield • Rodman • Turin • West Turin • Williamstown • Worth

<u>Highways</u>

The residents of the CTHC region are serviced by a total of 2872.87 miles of town, county and state highways. Of this total, 2490 miles (87%) are under town jurisdiction, 295 miles (10%) are under county jurisdiction, and 87 miles (3%) are under state jurisdiction.


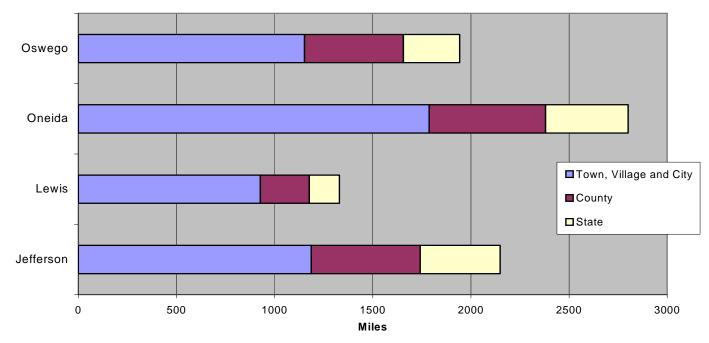


Figure 7. Total Centerline Highway Mileage of All Highways by County



	Town, Village and City	County	State	Total of All
Jefferson	1186.79	554.98	407.56	2150.46
Lewis	927.88	248.64	154.23	1330.75
Oneida	1787.44	592.74	420.59	2849
Oswego	1152.89	503.05	286.75	1946.49

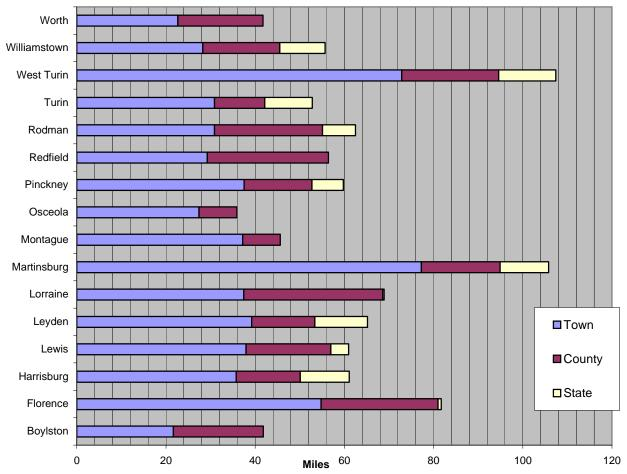


Figure 8. Centerline Highway Mileage by Jurisdiction